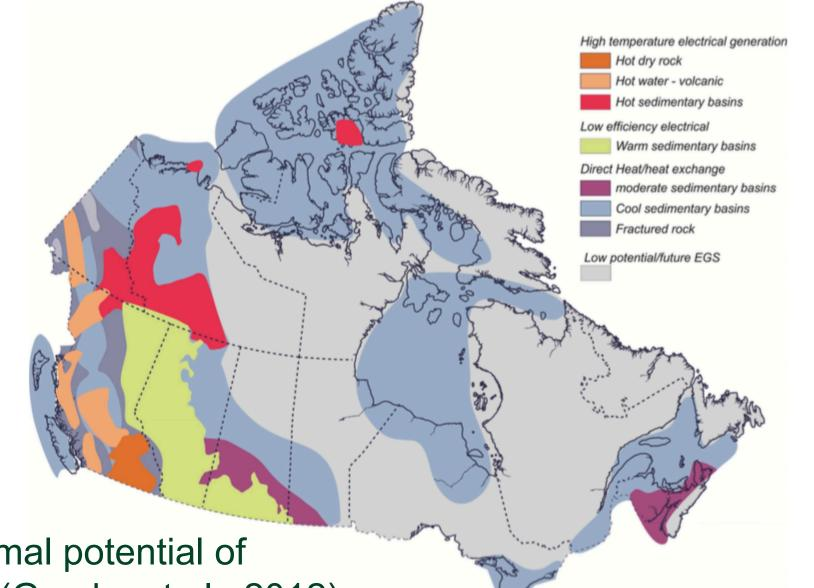
BACKGROUND

- Geothermal energy is a sustainable natural resource that promises low greenhouse gas emissions, a small spatial footprint, and high capacity base-load power.
- High upfront cost and poor constraints on reservoir characteristics have hindered development of geothermal energy in Canada, despite high potential in the west.
- A viable geothermal resource requires: -heat source (magma body, thin continental crust, etc.). -permeable reservoir at depth.
 - -fluids (water or steam) to transport heat to the surface.



Geothermal potential of Canada (Grasby et al., 2012).

SHORT-TERM OBJECTIVES

Rocky Mountain Trench and Tintina Fault

- Collate pre-existing information including: bedrock mapping, structural geology, and geophysical surveys.
- Pick strategic study locations within the Rocky Mountain Trench and/or Tintina Fault exhibiting significant geothermal potential.
- Possible sites include: Invermere and Valemount in BC, Ross River and Watson Lake in the Yukon.

Western Canada Sedimentary Basin

- Revise geological and temperature models for selected geothermal reservoirs.
- Strategies for heat extraction will be modelled using reservoir modelling software
- Select preferred locations for demonstration projects within the Western Canada sedimentary basin

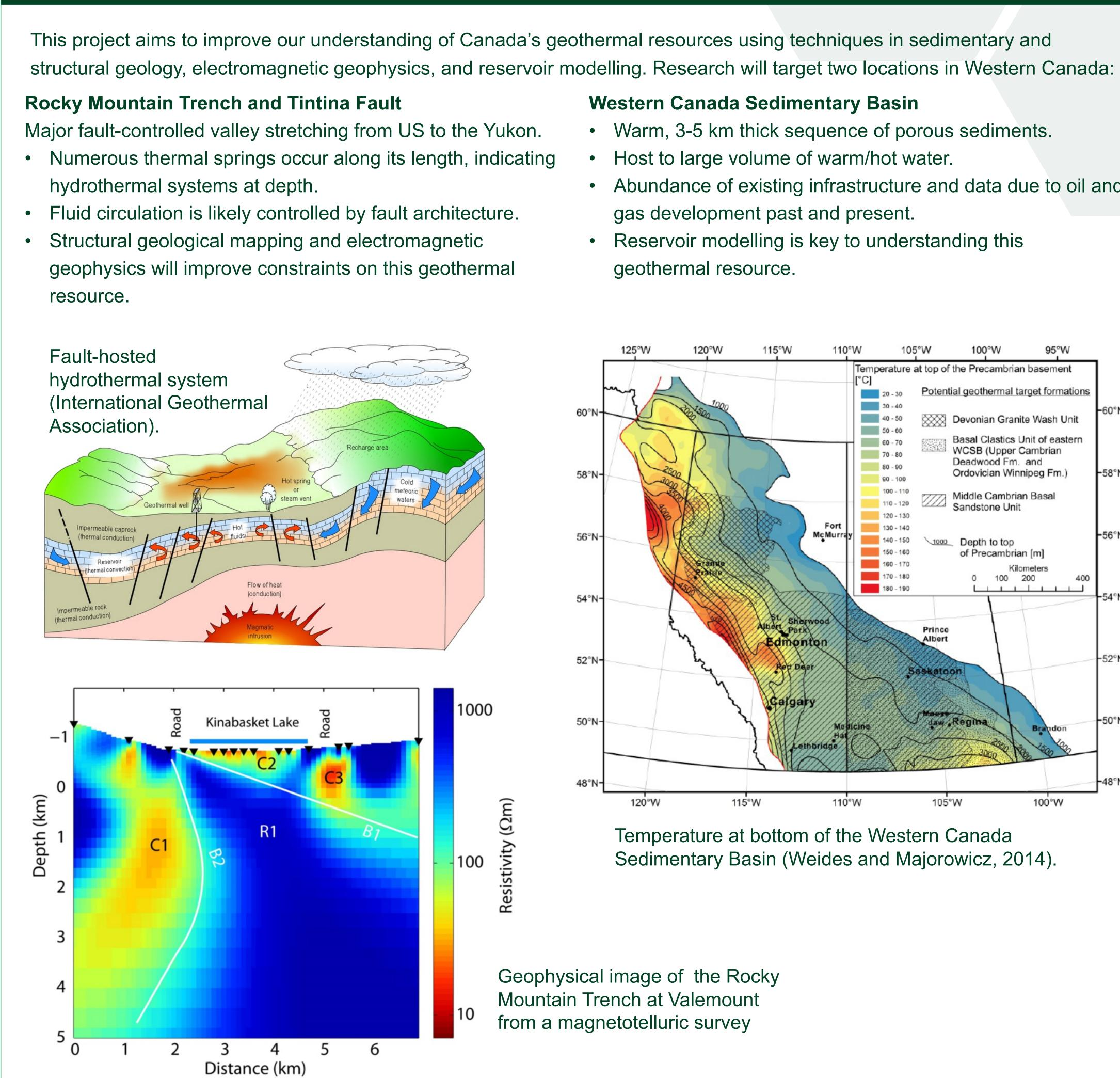
Societal aspects of geothermal energy production

- Investigate public perceptions of geothermal energy production, as compared to other energy sources.
- Develop strategies to mitigate impact of geothermal energy production on local communities.

¹Earth and Atmospheric Sciences, University of Alberta, Edmonton, AB, Canada ²Department of Physics, University of Alberta, Edmonton, AB, Canada ³Alberta School of Business, University of Alberta, Edmonton, AB, Canada ⁴Department of Chemical and Materials Engineering, University of Alberta, Edmonton, AB, Canada ⁵Agricultural, Life & Environmental Sciences, University of Alberta, Edmonton, AB, Canada

Imaging, Characterizing and Modeling Canada's Geothermal Resources J. Banks¹, M.J. Unsworth^{1,2}, J. Gehman³, N. Harris¹, L. Lefsrud⁴, J. Parkins⁵, T. Finley¹, C. Hanneson², B. Lee², C. Noyahr¹, and E. Renaud¹

PROJECT OVERVIEW



THEME OVERVIEW

Geothermal

Canada's geoscape possesses more potential geothermal energy than hydrocarbon energy, but numerous challenges must be overcome if this renewable resource is to be effectively harnessed. Reservoirs of geothermal energy must be located, characterized, and modeled. The nature of the interaction between rock at reservoir sites and geothermal fluids must be understood, and the potential costs of exploiting them in real-world scenarios must be understood. At the same, new engine technologies must be developed to enable generation of power from geothermal heat sources with non-ideal temperatures.

Western Canada Sedimentary Basin • Warm, 3-5 km thick sequence of porous sediments. • Host to large volume of warm/hot water. Abundance of existing infrastructure and data due to oil and gas development past and present. Reservoir modelling is key to understanding this geothermal resource. Temperature at top of the Precambrian basement Potential geothermal target formations Devonian Granite Wash Unit Basal Clastics Unit of eastern WCSB (Upper Cambrian Deadwood Fm. and Ordovician Winnipeg Fm.) Middle Cambrian Basal Sandstone Unit f Precambrian [m] 100 200 180 - 190 52°N

Temperature at bottom of the Western Canada Sedimentary Basin (Weides and Majorowicz, 2014).

Geophysical image of the Rocky Mountain Trench at Valemount from a magnetotelluric survey

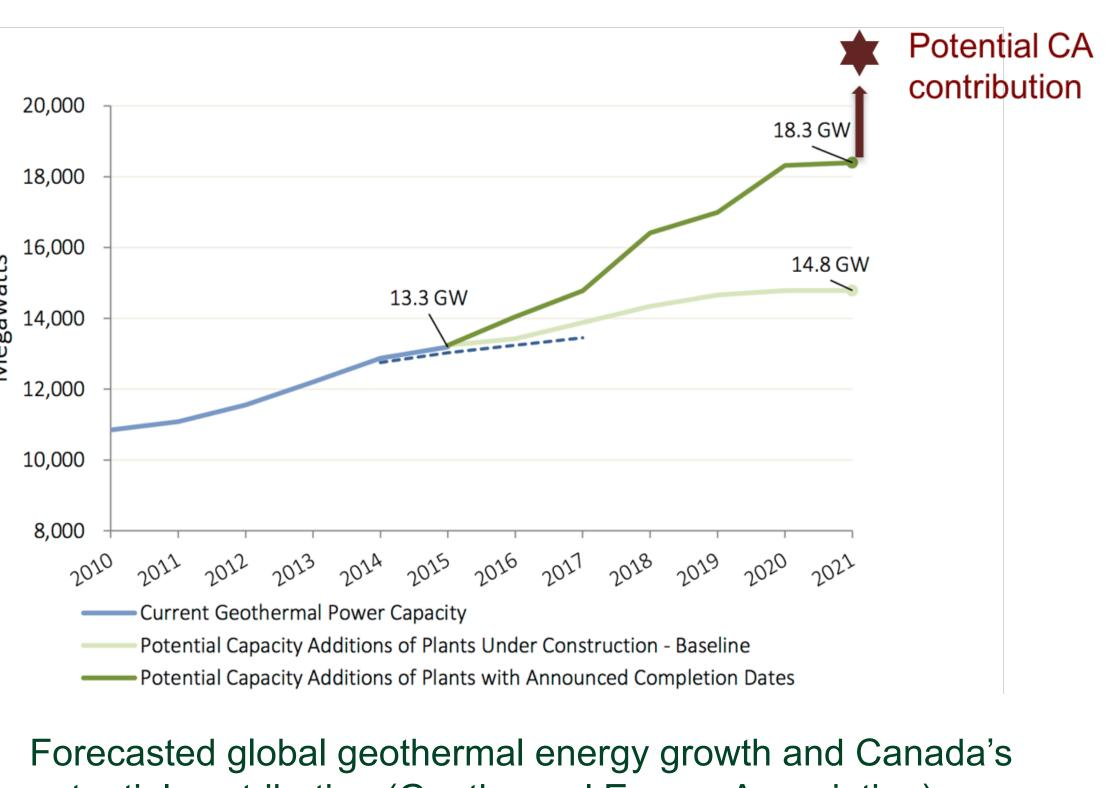
UNIVERSITY OF ALBERTA FUTURE ENERGY SYSTEMS

EXPECTED OUTCOMES

- Provide scientific results that will reduce risk of capital investment in geothermal energy in Western Canada.
- Improve knowledge of the spatial distribution of geothermal resources in Western Canada.
- Enable the development of Canada's first geothermal power plants.
- Contribute to Canada's renewable energy portfolio.
- Extend life of oil and gas infrastructure, and utilize existing technical expertise.
- Develop strategies to minimize the impact of geothermal energy development on local communities.



Geothermal test well at Mount Meager, British Columbia (Western GeoPower).



potential contribution (Geothermal Energy Association).







This research has been undertaken thanks in part to funding from the Canada First Research Excellence Fund.